

AGENDA SUPPLEMENT (1)

Meeting: Electoral Review Committee

Place: Kennet Room - County Hall, Bythesea Road, Trowbridge, BA14 8JN

Date: Tuesday 23 July 2019

Time: 3.30 pm

The Agenda for the above meeting was published on 15 July 2019. Additional documents are now available and are attached to this Agenda Supplement.

Please direct any enquiries on this Agenda to Kieran Elliott of Democratic Services, County Hall, Bythesea Road, Trowbridge, direct line 01225 718504 or email kieran.elliott@wiltshire.gov.uk

Press enquiries to Communications on direct lines (01225)713114/713115.

This Agenda and all the documents referred to within it are available on the Council's website at www.wiltshire.gov.uk

6 Electoral Review Update (Pages 3 – 26)

A draft submission to the further limited consultation of the Local Government Boundary Commission for England is attached.

DATE OF PUBLICATION: 22 July 2019



Agenda Item 6

Wiltshire Council

Electoral Review Committee

23 July 2019

Further Limited Consultation of the Local Government Boundary Commission for England

Purpose

1. To approve a draft response to the Local Government Boundary Commission for England ("The Commission") regarding its further limited consultation on its new set of draft recommendations setting out a proposed pattern of electoral divisions.

Background

- 2. On 15 September 2017 Wiltshire Council ("The Council") was notified by the Local Government Boundary Commission for England ('the Commission') of its intention to carry out an electoral review of the Council in its 2018/19 work programme.
- On 17 October 2017 Council established the Electoral Review Committee ('the Committee') to progress the Council's response to the review, and to formulate recommendations on any submissions to be made to the Commission during the review process.
- 4. Following two submissions from the Council, on 28 August 2018 the Commission announced that it was minded to agree a council size of 98 councillors, noting its decision was taken 'in the context of the Area Boards and their importance to the Council's decision-making process'.
- 5. A consultation on a pattern of divisions was therefore launched to run from 28 August -5 November 2018. The Council, following consideration of evidence by the Committee, approved a submission on a proposed pattern of divisions at its meeting on 16 October 2018.
- A consultation on <u>draft recommendations</u> from the Commission was launched from 5
 February 15 April 2019. The Council, following consideration of evidence by the
 Committee, approved a submission in response at its meeting on 25 March 2019.
- 7. The Commission was due to announce its final recommendations on 2 July 2019. These would have been either approved or rejected by Parliament, and would not have been amendable. However, the Commission instead informed the Council it would launch an additional consultation period on revised draft recommendations, which would run from 2 July 2019 29 July 2019. The consultation is only in relation to specific areas.
- 8. At its meeting on 9 July 2019 Full Council delegated responsibility for approval of a response to the further limited consultation to the Committee due to the timescales necessary to respond.

Main Considerations

- 9. The Committee considered the revised draft recommendations of the Commission informally at a workshop on 15 July 2019. A meeting was also held for local members whose divisions are impacted by the proposals at a meeting on 5 July 2019.
- 10. As the Commission itself recognised, it has been very difficult to propose a suitable pattern of divisions for the southern part of council area. This was why it accepted a division of over 10% variance 'having regard to the boundaries of parishes in that part of Wiltshire' in its draft recommendations. This required the combination of some parishes that was not ideal in some cases, due to the need for a cohesive county wide proposal.
- 11. It is recognised that a lot of representations had been received by the Commission in certain areas, in particular around Winterslow and Firsdown, and that the Commission had sought to address the concerns expressed in those areas.
- 12. However, how the Commission has sought to address those concerns leads to significant impacts across a very wide area of the council. Little explanation accompanies many of the Commission's proposed changes compared to their initial proposals, and in several cases the proposals are inferior when considered against the statutory criteria.
- 13. In particular, the Commission's attempts to address concerns raised in the public consultation have not paid sufficient regard to whether, on balance, the harm perceived in the specific areas concerned outweighs the overall harm to community interests and cohesion across the entire area. As the Commission has in most cases not explained why their own reasoning in many areas should now be disregarded, many of the changes would appear to be the result of a purely mathematical exercise.
- 14. The Committee members who attended the workshop considered a number of different responses, balancing the impacts of various proposals and seeing if there were ways to address the stated concerns of the Commission without causing greater difficulties overall.
- 15. It was concluded, however, that whilst the changes in specific areas were understandable in their intent, the overall impacts upon council divisions were of less suitable electoral equality, had an even greater negative impact upon community interest and cohesion, and therefore did not aid effective and convenient local governance.
- 16. It is therefore recommended that the Committee approve a draft response restating its last proposals as the most suitable against all three statutory criteria.

Safeguarding Implications

17. There are no safeguarding implications.

Public Health Implications

18. There are no public health implications.

Procurement Implications

19. There are no procurement implications.

Equalities Implications

20. There are no equalities implications.

Environmental Implications

21. There are no environmental implications.

Financial Implications

22. Community Governance Reviews will involve significant ongoing work. Consideration will need to be given to securing additional resourcing once the scope of the review has been determined.

Legal Implications

23. The Electoral Review is a statutory process carried out by the Commission in accordance with its obligations and powers as set out in the Local Democracy, Economic Development and Construction Act 2009.

Risks

24. If the Council fails to respond to the review the Commission would determine matters based on the submission of other interested parties.

Next Steps

25. Following consideration of all representations the Commission will publish its final recommendations detailing a pattern of divisions and division names in Autumn 2019. At that stage the proposals can no longer be amended, but will be laid before Parliament where they can be either accepted or rejected. This would be scheduled to take place from early 2020 onwards, and come into effect for the unitary elections in May 2021.

Proposal

26. To approve the draft submission as detailed in **Appendix A**, subject to any necessary consequential changes to the documentation by the Director of Legal, Electoral and Registration Services after consultation with the Chairman of the Electoral Review Committee.

Ian Gibbons - Director of Legal, Electoral and Registration Services

Report Author: Kieran Elliott, Senior Democratic Services Officer, 01225 718504, kieran.elliott@wiltshire.gov.uk

Appendices

Appendix A – Draft Submission to the Further Limited Consultation of the LGBCE

Background Papers

Initial Draft Recommendations of the LGBCE


Wiltshire Council Initial Response to the LGBCE

Revised Draft Recommendations of the LGBCE

Technical Guidance of the LGBCE

Electoral Review

Wiltshire Council Response to the Further Limited Consultation of the Local Government Boundary Commission for England July 2019



Executive Summary

- 1. This document sets out the response of Wiltshire Council ("The Council") to the revised draft recommendations of the Local Government Boundary Commission for England ("The Commission") in its further limited consultation announced on 2 July 2019.
- 2. As a result of the limited timescale for a response, the Council at its meeting on 9 July 2019 delegated approval of a response to the Electoral Review Committee ("The Committee"), a politically balanced committee of the Council.
- The response was prepared following consideration of the revised draft recommendations by the Committee and engagement with members of the Council. It was approved subject to any necessary consequential amendments at a meeting of the Committee on 23 July 2019.
- 4. In summary, the Council recognises the attempt by the Commission to resolve concerns expressed during the consultation on the initial draft recommendations and noted that some of the changes made did address those concerns. However, the Council considers that in so doing the revised proposals have, in some areas, resulted in greater harm to communities when considered within the context of the entire area affected. The Council therefore cannot support the revised draft recommendations as they stand, as it feels that that on balance other solutions address most of the concerns whilst causing less harm to other areas.
- 5. This submission should be read in conjunction with previous submissions.

Council Response

After much consideration the Council believes that, on the balance of evidence as weighed against the statutory criteria, it must object to the Commission's revised draft recommendations and restate its previous submission. In nearly all cases the changes proposed by the Commission across the entire area are the result of considering one statutory criteria, electoral equality, while only considering community identity impacts in one area.

Old Sarum & Lower Bourne Valley, and Laverstock

Objection: Electoral equality, effective and convenient local governance and community identity and cohesion

The Commission's initial draft recommendations in the Southern Wiltshire area were regarded by the Council as wholly unacceptable against the statutory criteria. Arbitrary division of Laverstock & Ford Parish into three divisions and combination with the City of Salisbury for two of those proposed divisions was seen as both unnecessary and with considerable negative impacts upon community interests and identity due to the strength of community identity in opposition to such a proposal.

The Council was pleased, therefore, that in response to the arguments presented and public representation the Commission has recognised that this element of its initial recommendations were not suitable. While the Council must still object to the totality of the proposed revised recommendations for reasons that will be set out in later paragraphs, it strongly reiterates that the distinctiveness of the local community in this area requires that Laverstock & Ford not be combined within divisions containing sections of the City of Salisbury.

The Commission's reasoning to join the northern sections of Laverstock & Ford parish with Winterbourne and parts of Idmiston are not persuasive. Paragraph 18 of the report does not explain why this is a suitable proposal on anything other than electoral equality grounds, while it is self-evidently not suitable on community identity and cohesion grounds as a result of the splitting of Idmiston parish. Whilst there must be a balancing of the various statutory criteria, no acknowledgement that the division does not adhere to two criteria is included to indicate such a balancing assessment took place.

Furthermore, the proposals in this area divides the most significant communities in the Bourne Valley of Idmiston and Winerboune. The Commission had accepted the argument that all the valley communities had a natural affinity, and it would seem because of mathematical concerns arising from Winterslow it has decided to split the most populous parts of the Bourne Valley.

These and other changes all stem from the decision to combine Winterslow and Firsdown parishes, yet no assessment is evident in the report as to why it is acceptable to not adhere to the statutory criteria with a negative effect on Idmiston in order to achieve that. There is no indication that any assessment as to the relative harm has been undertaken. The Council would argue that as the Commission's own guidance emphasises that as parishes should be used as building blocks wherever possible, the argument that one parish must be split to accommodate the wishes of another parish which was not going to be split, is not a strong one. The split of a parish community between divisions is almost by definition more significant than separate parishes being included in different divisions, even though it is acknowledged they do have close connections. Both the Council and the Commission have previously made every effort to avoid splitting parishes unless

absolutely necessary. The parish of Idmiston also strongly objects to this proposal. Unlike the objections in Firsdown, the proposals can be amended without significant impacts all across the southern parts of the council area.

In relation to the dividing line within Laverstock & Ford parish, Ford forms part of the historical core of the parish along with the village of Laverstock, and has been separated by these proposals. Whilst the proposal is an improvement on the initial draft recommendations, other solutions exist which are better able to protect the community identity.

In relation to the proposals for the rest of Laverstock & Ford parish, the Council accepts that the narrow land link to join the Bishopdown Farm areas of the parish with Laverstock village are acceptable on the same basis as the council's own arguments relating to the Longhedge and Bishopdown Farm connections, but would argue that its own submission ensures a more coherent boundary, without the significant knock on effects caused elsewhere by the Commission proposals which require the land link to be so limited.

An additional concern is the scale of the proposed divisions. Longhedge and Old Sarum is an area which has seen significant levels of new development and is likely to see more in future years. Unlike the Council's Winterslow proposals which had +11% variance in an area which is unlikely to see development growth and so would reduce in scale over time, the Commission's proposed division starts at +13% and is likely to grow larger still. It is therefore not a suitable exception to the general policy of not exceeding 10% variance. As the Council notes further in relation to the Winterslow proposals, it understands why the Commission has sought to make even further exceptions to the criteria in order to resolve the concerns it received, but such a large division in an area that will continue to grow is also not adhering to the criteria of effective and convenient local governance, as it is not a long-term solution for the area.

The Council would further note that the Commission received representations against dividing the Woodford Valley in its initial consultation and accepted this was reasonable in the circumstances, and the same reasons and representations were received in the draft recommendations consultation. The Council restates its proposals for this area, noting that nothing prevents the parishes in the area from continuing to work with one another, and that the division was proposed because it ensured acceptable electoral equality as to remove Durnford would result in a division of -11%, overly small for an area that is also unlikely to see development growth. Whilst the Council is well aware Area Board formation is its own decision the Commission have made their decision on 98 councillors in the context of the area board system (even though the exact formation of those boards is not their decision), and the Commission's proposals would make it quite likely the Woodford Valley communities would not be in a community relationship with the Bourne Valley communities, as is presently the case, whereas they would under the Council's proposals even though the Woodford Valley itself would be across two divisions, without a parish being split.

Winterslow and Upper Bourne Valley

Objection – Effective and convenient local governance, community identity and cohesion

The Council notes the considerable public representations that the Commission received from residents of Firsdown. These were predominantly focused on two points, namely a lack of desire to be included within a division which would necessarily have to be within Salisbury Area Board, and that owing to historical and other connections they wished to be included in a division with the parish of Winterslow.

The Council does not dispute either of these desires, however the size of the parishes in the area in both population and geography constrains available options for an overall pattern of divisions, as the Commission itself noted at paragraph 133 in its draft recommendations when permitting a division above 10% variance in this area, 'having regard to the boundaries of parishes in that part of Wiltshire'.

It is understandable that the Commission has sought to address the many representations it received regarding Firsdown and Winterslow. As the Commission will see with responses from Idmiston in particular, however, no solution in this area will not cause considerable upset because even being more flexible with electoral equality the available options either combine areas with little connection or split parishes.

Therefore, the question is which solution has the most limited negative impact. The Council itself considered a great many potential division patterns across the Southern Wiltshire area, and although it would have been content to recommend the two parishes be combined in a division in isolation, the fundamental problem was that any attempt to do so, or indeed other solutions in the area, have wide ranging negative impacts upon several other areas.

This is clearly shown by the Commission's proposal as, with limited or even no explanation, the Commission has disregarded its own reasoned arguments for divisions stretching all the way to Warminster as a result of its attempt to 'resolve' the Firsdown and Winterslow conundrum. The Council strongly believes that while the initial draft recommendation proposal was certainly not regarded as ideal, any harm caused by the separation of Firsdown and Winterslow, which is not dismissed, is exceeded by the harm caused to other areas and the weakening of the overall pattern of divisions. It cannot be regarded as reasonable to disregard proposed divisions across such a wide-ranging area, which did not receive objection, to resolve a single issue, however important, if the harm to that area is mitigated or otherwise is exceeded in harm by the resulting changes.

There is a need to balance competing proposals which each have weaknesses. As the Commission have accepted that Laverstock & Ford should not be joined with the City of Salisbury, the Council would emphasise that while under the initial draft recommendations Firsdown would not be joined in a division with Winterslow, it would no longer be at risk of combination with the City as was also an expressed concern if the Commission accepted the Council's initial submission, and retained its own initial draft recommendation.

It is argued that whilst this is as noted not ideal for Firsdown, it ensures it will remain in close community connection with Winterslow through the Area Boards and has lesser cumulative harm than the changes across the Bourne Valley, Deverill Valley and South West Wiltshire combined. This is important context for considering any level of harm to Firsdown, given some degree of the concern at least was the Salisbury connection, which

is mitigated by the Council proposal even if it is not possible, without unacceptable wider impacts, to include it with Winterslow as they would prefer.

The proposals also ignore that Firsdown and Winterslow also have good connections with Pitton and Farley. Many of the public representations give reasons for Firsdown to also be included with Pitton in particular, which is in a joint parish council with Farley, evidencing strong community links between it and Winterslow. Whilst the Council reluctantly determined that the wishes of Firsdown could not be accommodated in combination either it with either Pitton or WInterslow because of the vast impacts elsewhere, the Commission report makes no mention of Pitton when explaining its latest proposal, only when referring to previous proposals.

If the representations that convinced the Commission are to be logically followed, Pitton and Farley should have also been included with Winterslow, as the three were mentioned together on numerous occasions by respondents. No recognition is given to this in the Commission report in the relevant paragraphs 8-10, therefore it would appear the representations from the community have either been ignored, or dismissed without acknowledgement. The Commission appears to be stating that the connections of Firsdown with Winterslow are of relevance, but the connections of Pitton with Firsdown and Winterslow are not. If the Commission has considered these connections and not weighted them to be as significant, this should have been stated in the report. The Council notes that Pitton and Farley are included with Winterslow under its proposals, and those of the initial draft recommendations, without the additional harm the Commission's Firsdown proposals cause.

In relation to the Upper Bourne Valley part of the proposals, in addition to the unacceptable subdivision of Idmiston parish the Council notes the very tenuous connections between the area and Winterslow. Whilst the Council accepts and has proposed where necessary combinations of areas with limited road links, as has the Commission, where other suitable proposals exist it is a relevant consideration that the road link in question is not as significant as a map would lead the Commission to believe. It is a military road which approximately half the year is closed (link to evidence of this).

For all these reasons, the Council strongly objects to the revised Commission proposals.

Wylye Valley

Objection - Electoral equality

The Commission previously overruled the Council and insisted the Wylye and Steeple Langford fit most suitably with the Nadder Valley division. The public representations contained on the Commission website do not appear to include any suggestion that the two parishes should instead be included with the Wylye Valley division, contrary to as stated in the report. Instead, the reasoning for the change appears to again be a consequential change as a result of decisions elsewhere. The very fact that such major changes in so many areas are necessary because of a single decision is an indication that the balance of the arguments suggests such a change should not be made.

Whilst the division would share character as a rural area, the Council objects on the grounds of electoral equality. -11% in an area unlikely to see much development is not a suitable proposal for the longer term as an exception to the criteria, not is such an exception necessary. The Wylye Valley also extends into the top part of the Deverills, and those three parishes are inextricably linked, two in a joint parish council. This would ensure a division of more than reasonable variance which share character as the rural

hinterland of Warminster and along the A36 towards Wilton.

The Council would therefore restate its previous proposal. It has superior electoral equality, does not combine the Deverill Valley with parishes to which it has no community connection to the south, and results in a more balanced division in Warminster North and Rural, rather than one dominated by its urban aspects to the detriment of the rural communities within it. As with proposals around Southwick, the Commission has accepted preserving rural community as a relevant factor in creating a division, and where a combination of rural and urban is unavoidable due to numbers, as with Warminster, an even combination is less harmful to rural community.

Upper Nadder and the Deverills

Objection – Community identity and cohesion and effective and convenient local governance.

The only statement in the report made in support of this radically different proposed division is that the parishes are of similar size. As the report states on several occasions the Commission suggests it 'must' revise its own proposals, as if this mathematical necessity as a result of other decisions removes any requirement to consider if the proposed areas have any sort of alignment of community or identity. This complete lack of consideration of the statutory criteria has not led to an acceptable proposal.

The Nadder Valley communities have, with no explanation as to why the Commission's own previous reasoning as to the community has been disregarded, been divided with the Chalke Valley area. The proposals ignore the sizable hill and geographic separation between the Deverills and the communities to the south, it ignores the east-west rather than north-south nature of the valleys in southern Wiltshire past the Deverills, it dismisses the strongly made representations that West Knoyle is closely aligned with Mere, it ignores that Horningsham has marginal connections with the Deverills which itself has little commonality with the rest of the division which is centred on the communities running south to Dorset or along the A303 leading to the east.

If it is felt that changes in other areas require the change and this proposal causes less harm the Council strongly disagrees, but that argument is not being made publicly in the Commission report so that they can be assessed and responded to it is hard to see how the Commission's proposals justify themselves on anything other than the grounds of electoral equality, as no community or governance reasoning is supplied. All divisions should wherever possible align to all three statutory criteria, and if this is not possible an explanation should be provided as to why one should overcome the others.

Therefore, given the lack of reasoning for the Commission's proposals and given the unacceptable community impacts in particular upon the Deverill valley area and West Knoyle, the Council objects to the proposals.

Tisbury and Mere

Objection – Community identity and cohesion, effective and convenient local governance

As acknowledged in the Commission report changes in Mere are the result of consequential changes made to other divisions. Mere and West Knoyle both strongly object to the separation of these two parishes into separate divisions. Whilst this might be claimed to be analogous to the Winterslow and Firsdown situation, the difference is that Mere and West Knoyle being included together does not have widespread affects across

a vast portion of Southern Wiltshire which requires the Commission to disregard its own reasoning without any objections across the area demanding this. The two parishes are also very closely aligned geographically and in local governance terms.

The Tisbury changes have been given no explanation at all other than the Commission 'must' revise its proposals. The Council cannot support a proposal which has no reasoning other than electoral equality. Given the need to consider all statutory criteria, even a slight community argument, for instance including Mere with West Knoyle, is of greater weight than no argument at all.

Alderbury and Whiteparish and Downton and Ebble Valley Objection – Effective and convenient local governance

These proposed divisions are the same or close to the same as their present boundaries. The Council acknowledges they are therefore acceptable on community grounds and indeed preferred by some of the parishes. However, as detailed at length above the wider impacts of such proposals are unacceptable when considered overall against the criteria of effective and convenient local governance. The proposals force the situation to the north that requires the splitting of a parish and the arbitrary inclusion of parishes to the west around Warminster.

Chalke Valley

Objection – Effective and convenient local governance

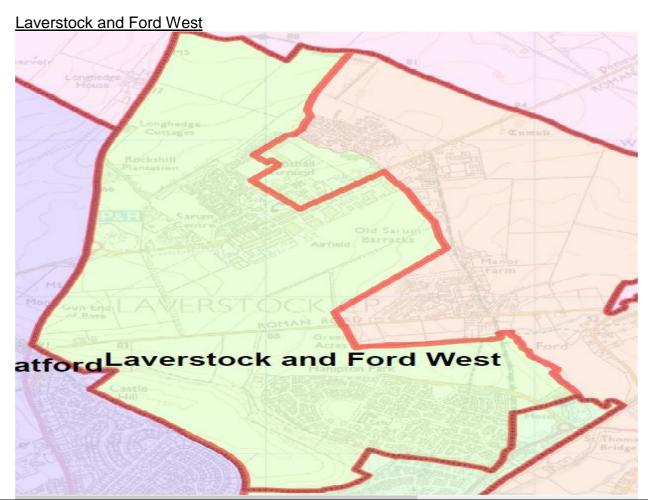
The Council acknowledges that a division comprised of two sections of communities north and south is not as unreasonable as some of the other proposals in the Commission's revised draft recommendations. However, there is no need to divide up the Nadder Valley in such a way and doing so causes unacceptable harm south of Warminster by requiring the Deverill Valley be joined to the communities of Nadder.

The Council restates its previous proposal, inclusive of Netherhampton parish being divided between Salisbury Harnham West and Wilton. That proposal accepted the reasoning of the Commission itself to include Coombe Bissett and Odstock, and excluding areas such as Compton Chamberlayne. Whilst not regarded as ideal by some of the parishes there is limited harm as a result, contrasted with the extreme proposals put forth by the Commission which disregard to no good purpose the statutory criteria for the sake of a single parish which will not be unduly harmed under other proposals.

Numbers and Maps

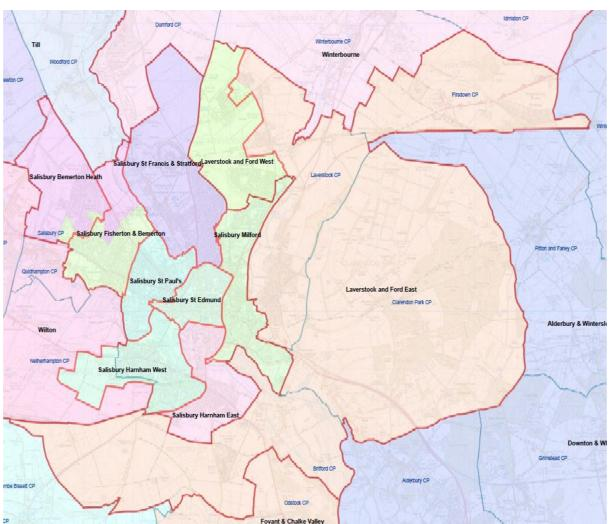


Polling district	Parish	Old Division	Electorate 2024
AU	Durnford	Bourne and Woodford Valley	286
BC	Idmiston	Bourne and Woodford Valley	629
BD	Idmiston	Bourne and Woodford Valley	272
BE	Idmiston	Bourne and Woodford Valley	873
DJ	Winterbourne	Bourne and Woodford Valley	1040
AC	Allington	Bulford Allington and Figheldean	460
AO	Cholderton	Bulford Allington and Figheldean	186
BJ	Newton Tony	Bulford Allington and Figheldean	328
Forecast Electora	te in 2024	4074 Va	ariance -4%

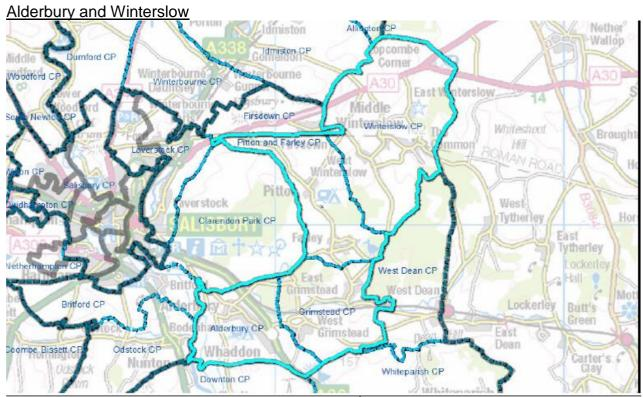


Polling district	Parish	Parish ward	Proposed Division	Electorate 2024
BS1	Laverstock & Ford	Bishopdown Farm	Laverstock and Ford West	1862
BS2	Laverstock & Ford	Bishopdown Farm	Laverstock and Ford West	632
BS3	Laverstock & Ford	Bishopdown Farm	Laverstock and Ford West	0
BG2 (part)	Laverstock & Ford	Ford, Old Sarum and Longhedge	Laverstock and Ford West	1816
			Total	4310 +1%

Laverstock and Ford East

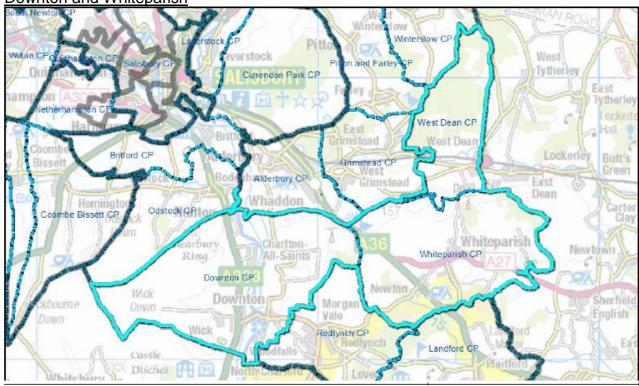


Polling district	Parish	Parish ward	Proposed Division	Electorate 2024
AJ	Britford		Laverstock and Ford East	300
DT	Clarendon Park		Laverstock and Ford East	210
DK	Firsdown		Laverstock and Ford East	508
BG1	Laverstock & Ford	Laverstock and Milford	Laverstock and Ford East	2164
BG2 (part)	Laverstock & Ford	Ford, Old Sarum and Longhedge	Laverstock and Ford East	1320
			Total	4502 +6%



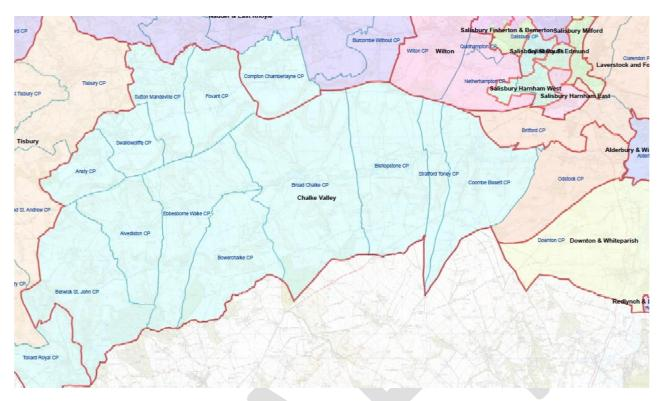
Polling district	Parish	Old Division	1	E	ectorate 2024	
AA	Alderbury	Alderbury ar Whiteparish	nd	71	13	
AB	Alderbury	Alderbury ar Whiteparish	nd	11	138	
BB1	Grimstead	Alderbury ar Whiteparish	nd	15	51	
BB2	Grimstead	Alderbury ar Whiteparish	nd	32	26	
BM1	Pitton & Farley	Winterslow .		27	77	
BM2	Pitton & Farley	Winterslow		38	30	
DM1	Winterslow	Winterslow		70	01	
DM2	Winterslow	Winterslow		10)51	
Forecast Elector	orate in 2024	4737	Variance		+11%	

Downton and Whiteparish

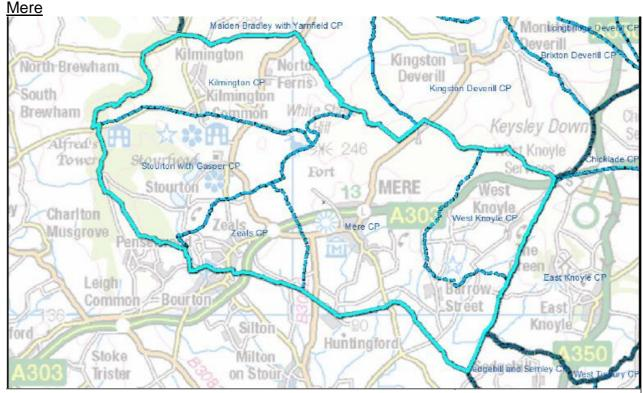


Polling district	Parish	Old	d Division	Electorate	2024
DG1	Whiteparish		erbury and iiteparish	1232	
DG2	Whiteparish		erbury and liteparish	34	
AS	Downton		wnton and Ebble ley	2630	
AT	Downton		wnton and Ebble ley	165	
DF	West Dean	Wii	nterslow	204	
Forecast Electorate in 2024			4266	Variance	0%

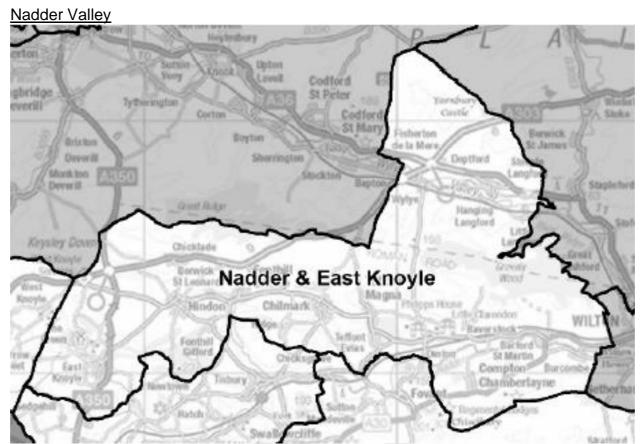
Fovant and Chalke Valley



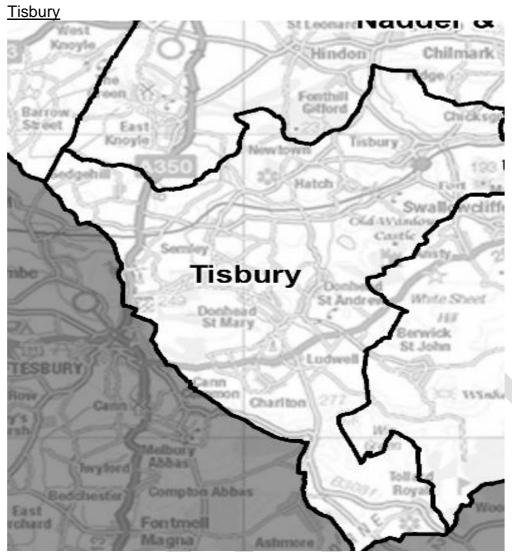
Polling district	Parish	Proposed Division	Electorate 2024
AH	Bishopstone	Fovant and Chalke Valley	541
Al	Bowerchalke	Fovant and Chalke Valley	342
AK	Broadchalke	Fovant and Chalke Valley	556
AQ	Coombe Bissett	Fovant and Chalke Valley	600
AX	Ebbesbourne Wake	Fovant and Chalke Valley	189
AZ	Fovant	Fovant and Chalke Valley	567
BK	Odstock	Fovant and Chalke Valley	457
DS	Stratford Tony	Fovant and Chalke Valley	56
EA	Alvediston	Fovant and Chalke Valley	82
EB	Ansty	Fovant and Chalke Valley	112
ED	Berwick St John	Fovant and Chalke Valley	224
GN	Sutton Mandeville	Fovant and Chalke Valley	216
GP	Swallowcliffe	Fovant and Chalke Valley	166
		Total	4108 -4%



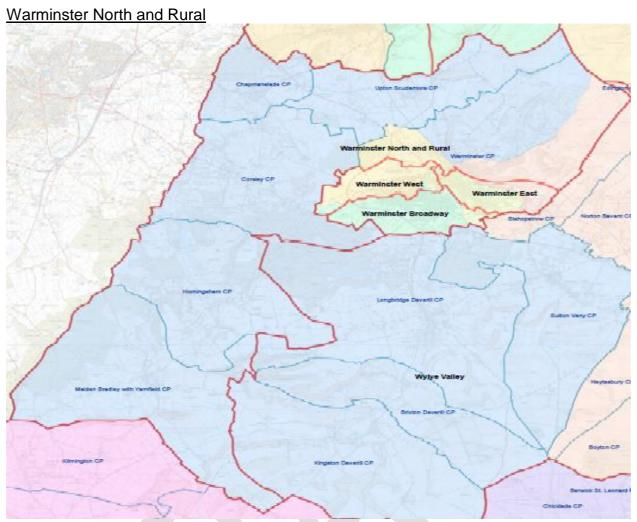
Polling district	Parish		Old Divis	sion	Electora	ate 2024
FI	Kilmington		Mere		233	
GA	Mere		Mere		2743	
GM	Stourton		Mere		174	
IN	West Knoyle)	Mere		140	
IS	Zeals		Mere		585	
Forecast Electorate in 2024		3876		Varia	nce	-9%



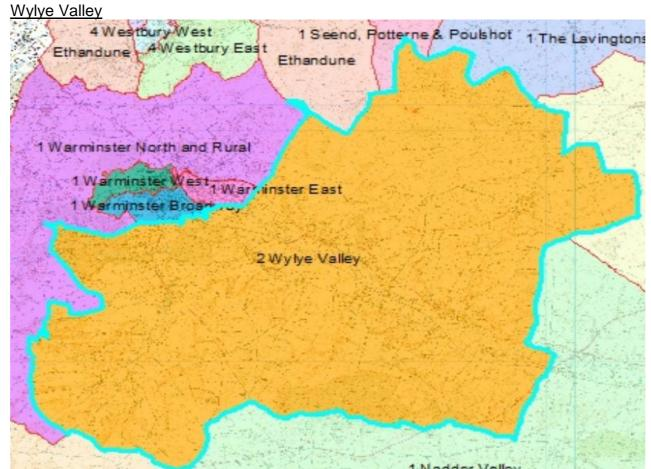
Numbers as per Commission proposal, but to be named Nadder Valley.



Numbers as per Commission initial draft recommendations.



Polling district	Parish	Parish ward	Proposed Division	Electorate 2024
EN1	Chapmanslade		Warminster North and Rural	624
ER1	Corsley		Warminster North and Rural	589
IC1	Warminster	Warminster Copheap Ward	Warminster North and Rural	1312
ID1 (Part)	Warminster	Warminster West Ward	Warminster North and Rural	854
IE2 (part)	Warminster	Warminster East Ward	Warminster North and Rural	170
IG1	Upton Scudamore		Warminster North and Rural	266
FM	Maiden Bradley with Yarnfield		Warminster North and Rural	290
DS	Horningsham		Warminster North and Rural	255
			Total	4360 +2%



Polling district	Parish	Parish ward	Proposed Division	Electorate 2024
EE6	Bishopstrow		Wylye Valley	112
EE7	Bishopstrow		Wylye Valley	5
EE8	Bishopstrow		Wylye Valley	8
EF6	Boyton		Wylye Valley	148
EP1	Chitterne	Chitterne All Saints Ward	Wylye Valley	181
EP7	Chitterne	Chitterne St Mary Ward	Wylye Valley	70
EQ1	Codford		Wylye Valley	716
EQ7	Sherrington		Wylye Valley	45
FA1	Heytesbury		Wylye Valley	635
FA7	Knook		Wylye Valley	71
FJ6	Kingston Deverill		Wylye Valley	235
FJ7	Brixton Deverill		Wylye Valley	73
FL1	Longbridge Deverill		Wylye Valley	726
GD6	Norton Bavant		Wylye Valley	106
GL6	Stockton		Wylye Valley	147
GO1	Sutton Veny		Wylye Valley	596
IA6	Upton Lovell		Wylye Valley	135
			Total	4009 -6%

